

Regulation Committee 16 March 2023

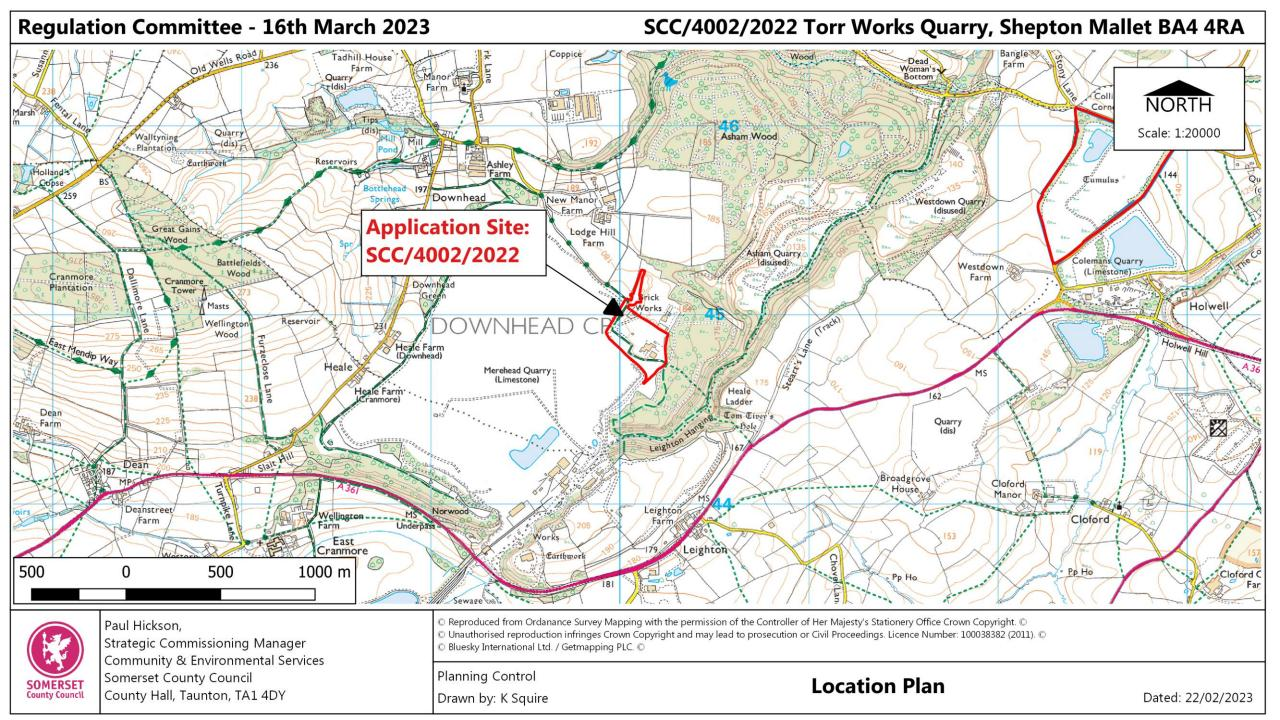
Item 5 – SCC/4002/2022 Torr Works Quarry, East Cranmore, Shepton Mallet BA4 4RA. Demolition of Torr Blockworks and lateral extension of quarry on land at Torr Works

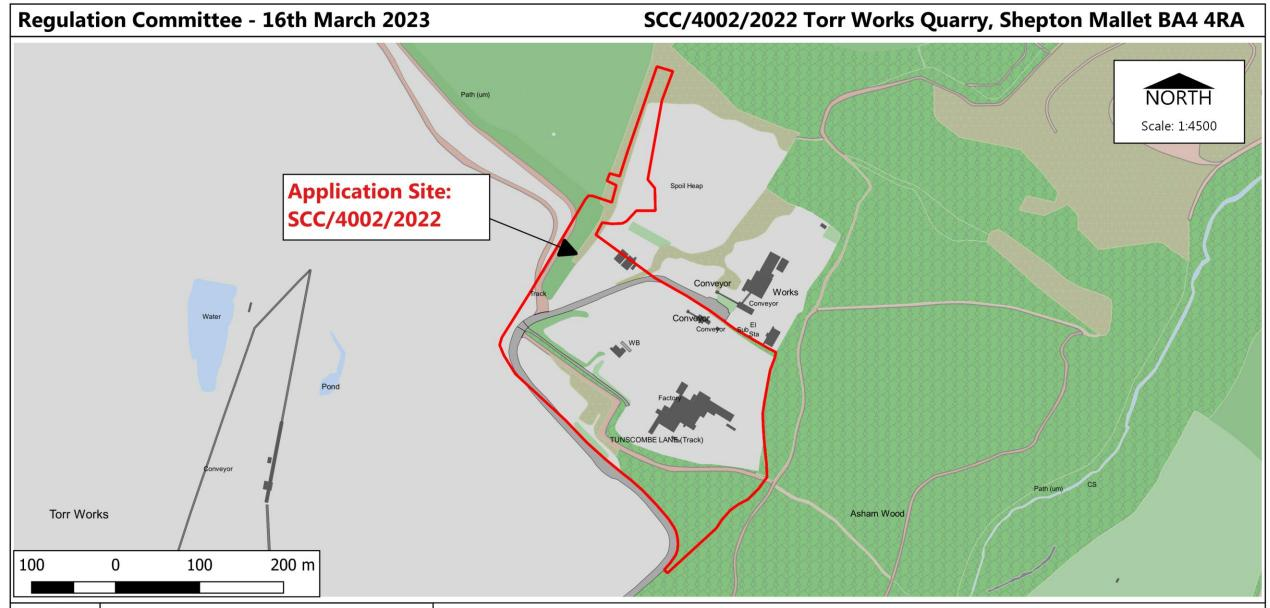
Item 5: Torr Works Quarry, East Cranmore, Shepton Mallet BA4 4RA

Application number: SCC/4002/2022

Application Proposal:

Demolition of Torr Blockworks and lateral extension of quarry on land at Torr Works.







Paul Hickson,
Strategic Commissioning Manager
Community & Environmental Services
Somerset County Council
County Hall, Taunton, TA1 4DY

© Reproduced from Ordanance Survey Mapping with the permission of the Controller of Her Majesty's Stationery Office Crown Copyright. ©

© Unauthorised reproduction infringes Crown Copyright and may lead to prosecution or Civil Proceedings. Licence Number: 100038382 (2011). ©

© Bluesky International Ltd. / Getmapping PLC. ©

Planning Control Drawn by: K Squire

Site Plan

Dated: 22/02/2023

Regulation Committee - 16th March 2023

SCC/4002/2022 Torr Works Quarry, Shepton Mallet BA4 4RA





Paul Hickson, Strategic Commissioning Manager Community & Environmental Services Somerset County Council County Hall, Taunton, TA1 4DY © Reproduced from Ordanance Survey Mapping with the permission of the Controller of Her Majesty's Stationery Office Crown Copyright. © Unauthorised reproduction infringes Crown Copyright and may lead to prosecution or Civil Proceedings. Licence Number: 100038382 (2011). ©

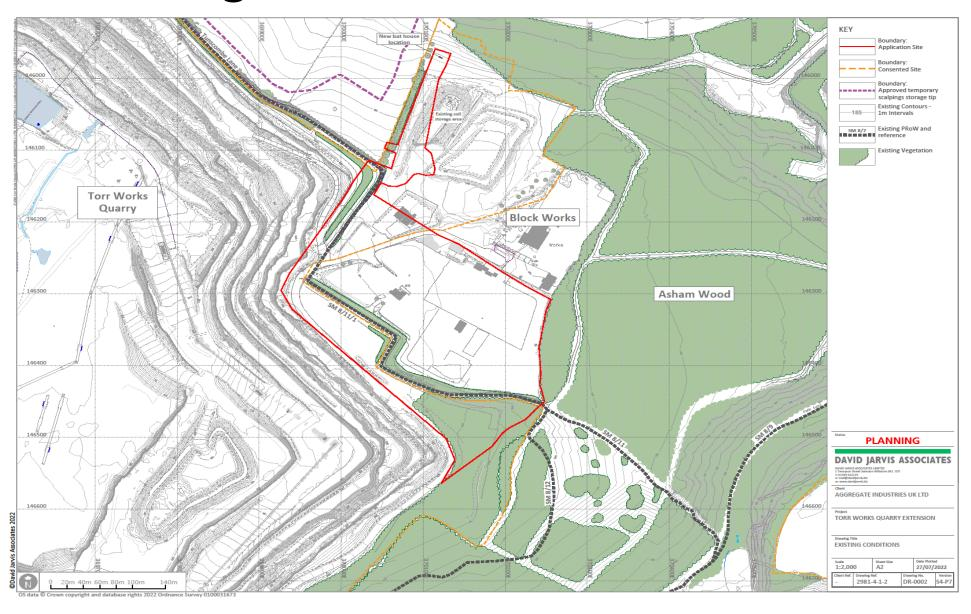
© Bluesky International Ltd. / Getmapping PLC. ©

Planning Control Drawn by: K Squire

Aerial Plan

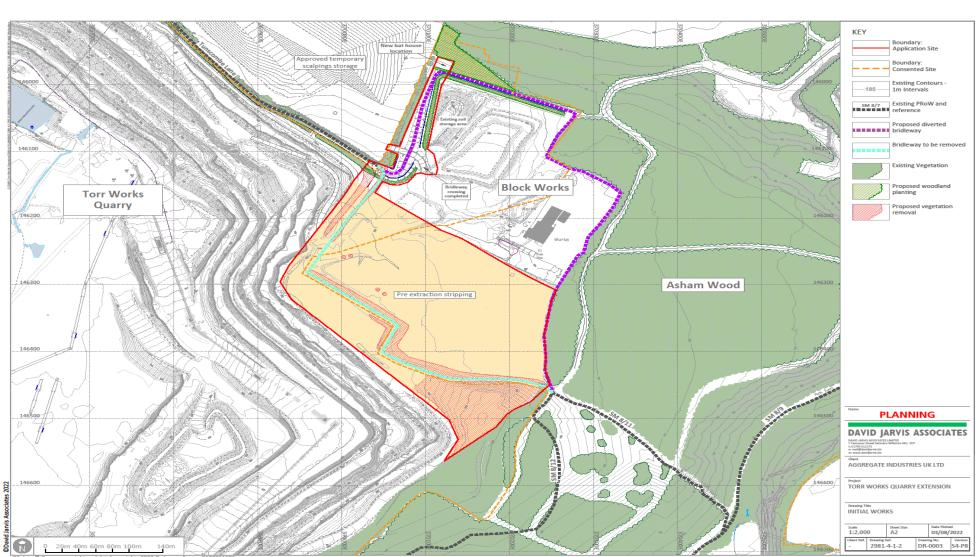
Dated: 22/02/2023

As Existing



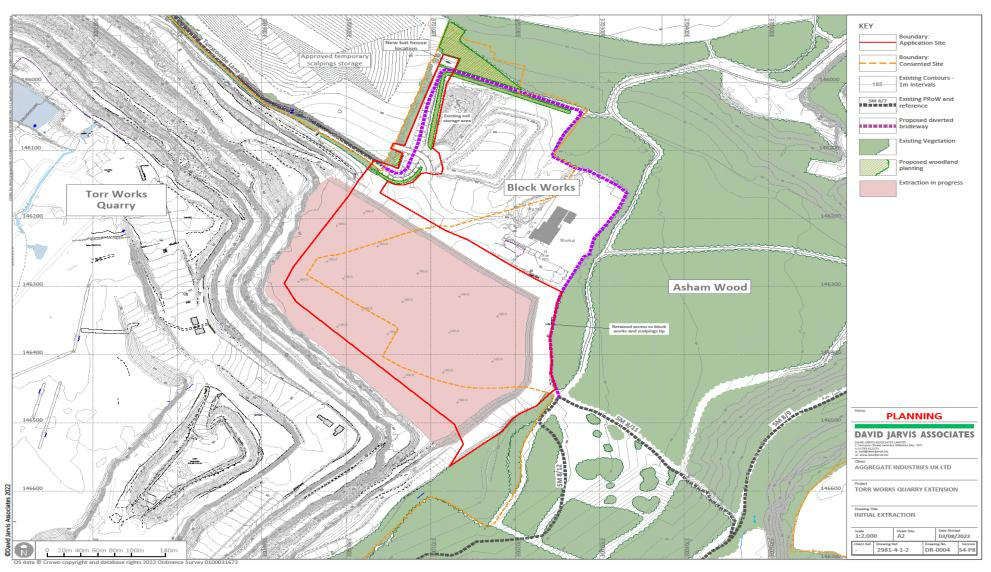


Initial Works



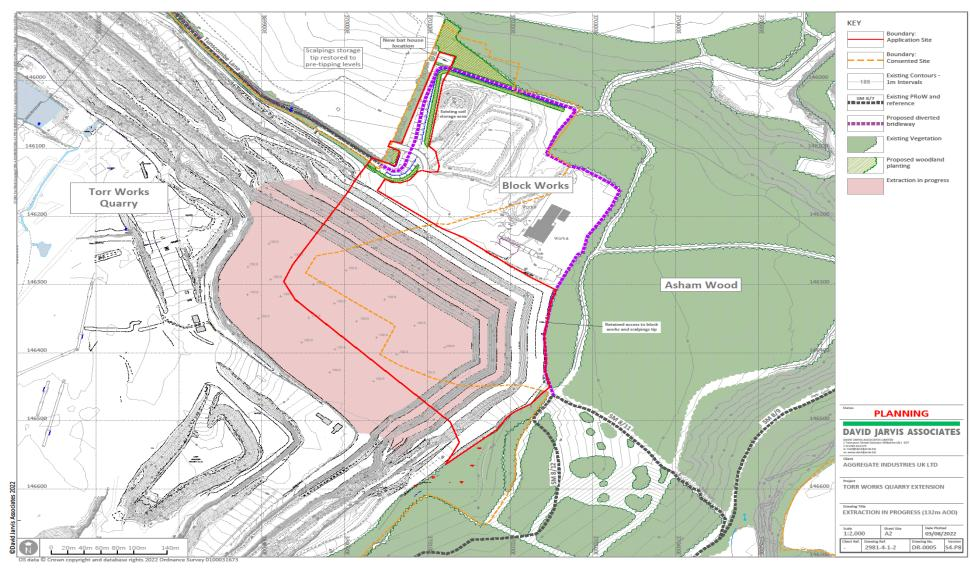


Initial Extraction





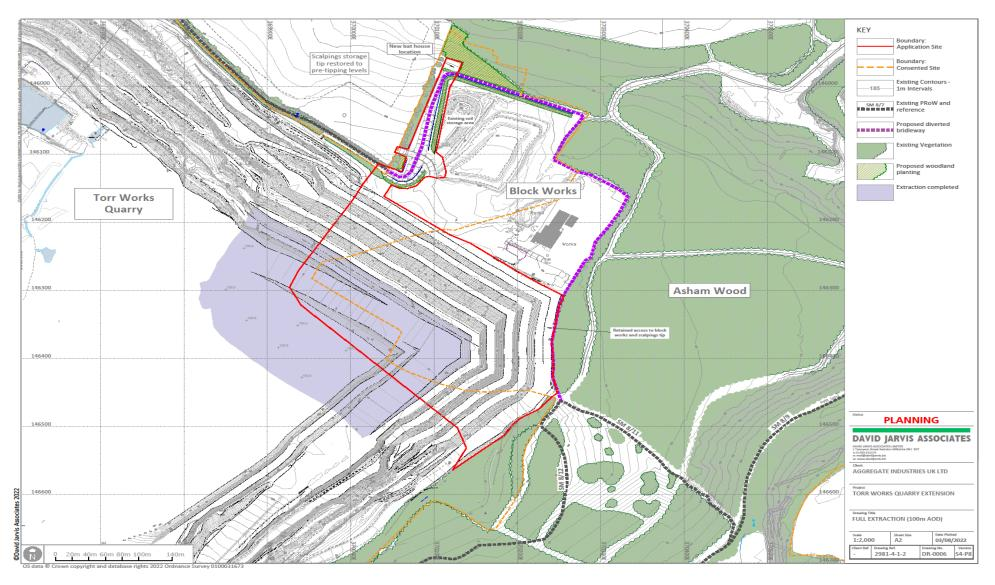
Extraction In Progress





Full Extraction





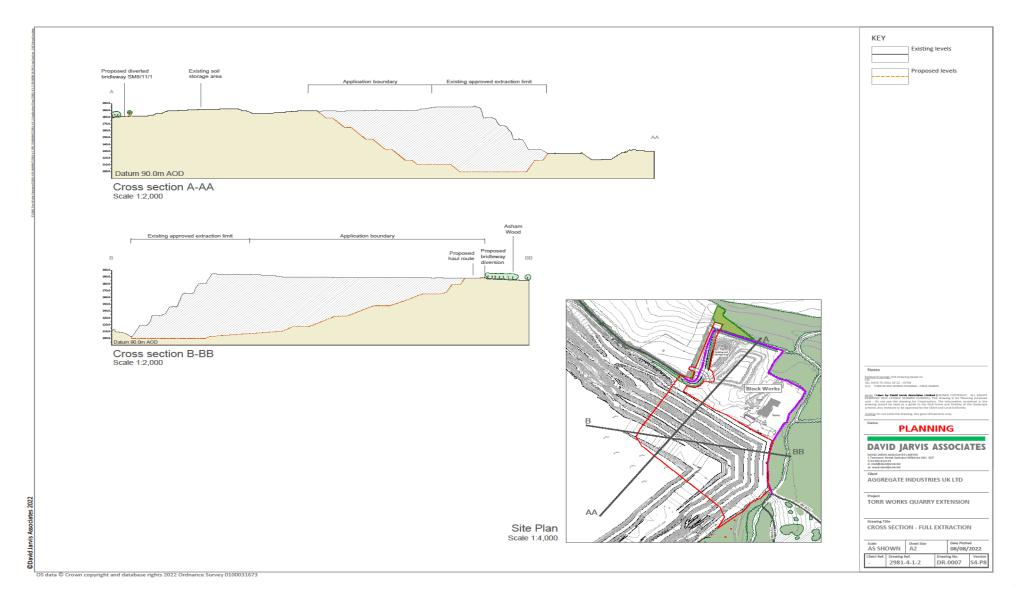
Proposed Restoration











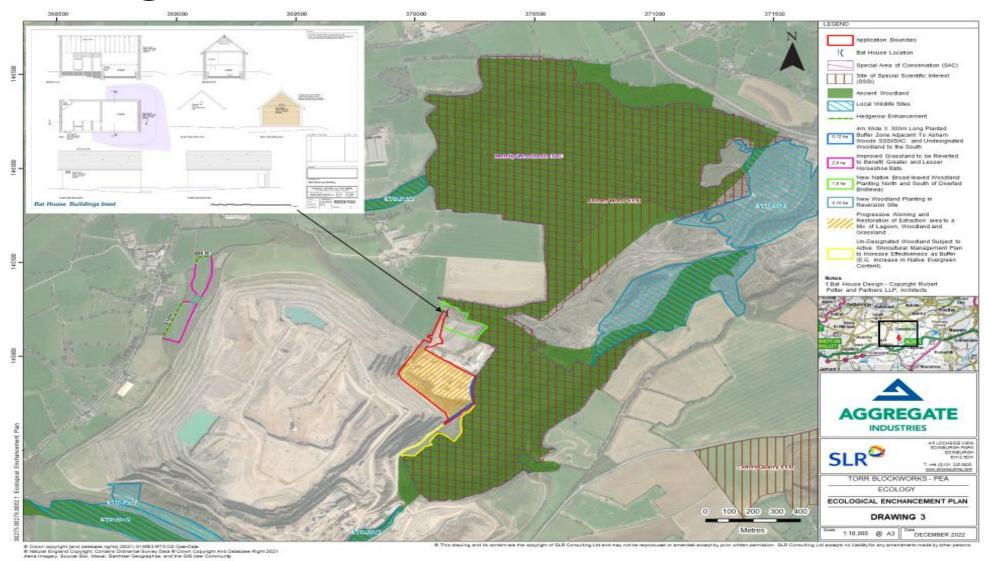






Ecological Enhancement Plan









- Policy context and the principle of the development
- Impact on the living conditions of local residents noise, dust, vibration
- Impact on the amenity of the local area landscape and visual impact, footpaths
- Impact on the environment- groundwater and flood risk, ecology and habitats, climate change
- Traffic and highways matters





- It is recommended that planning permission be granted subject to the conditions set out in section 10 of this report
- The prior completion by the applicant and all other parties as necessary of a Section 106 Agreement to secure ecological mitigation including provision of a minimum of 2.05 hectares of woodland planting and 2.8ha of grassland reversion accessible to greater horseshoe bats to comprise: 2.05ha native woodland / woodland buffer planting; 0.10ha native woodland planting in the grassland reversion site; 0.12ha of buffer planting alongside the undesignated woodland to the south of Asham Woods; 2.8ha of grassland reversion; and 310m of hedgerow enhancement. The habitat should be broadly consistent with the Ecological Enhancement Plan as contained within the shadow HRA (SLR, 2023).
- Landscape and Ecological Management Plan (LEMP).
- Programme of implementation.
- Long-term maintenance and management scheme for the woodland planting and grassland reversion, to include legal and financial mechanisms.
- Water monitoring and other measures in line with those agreed for the main site (application reference 2010/0984) contained in the section 106 agreement dated 7th August 2012
- Provision for future maintenance of the bridleway diversion
- The works associated with the diversion of the bridleway SM8/11/1 iii authority to undertake any minor non-material editing which may be necessary to the wording of those conditions being delegated to the Service Director.